
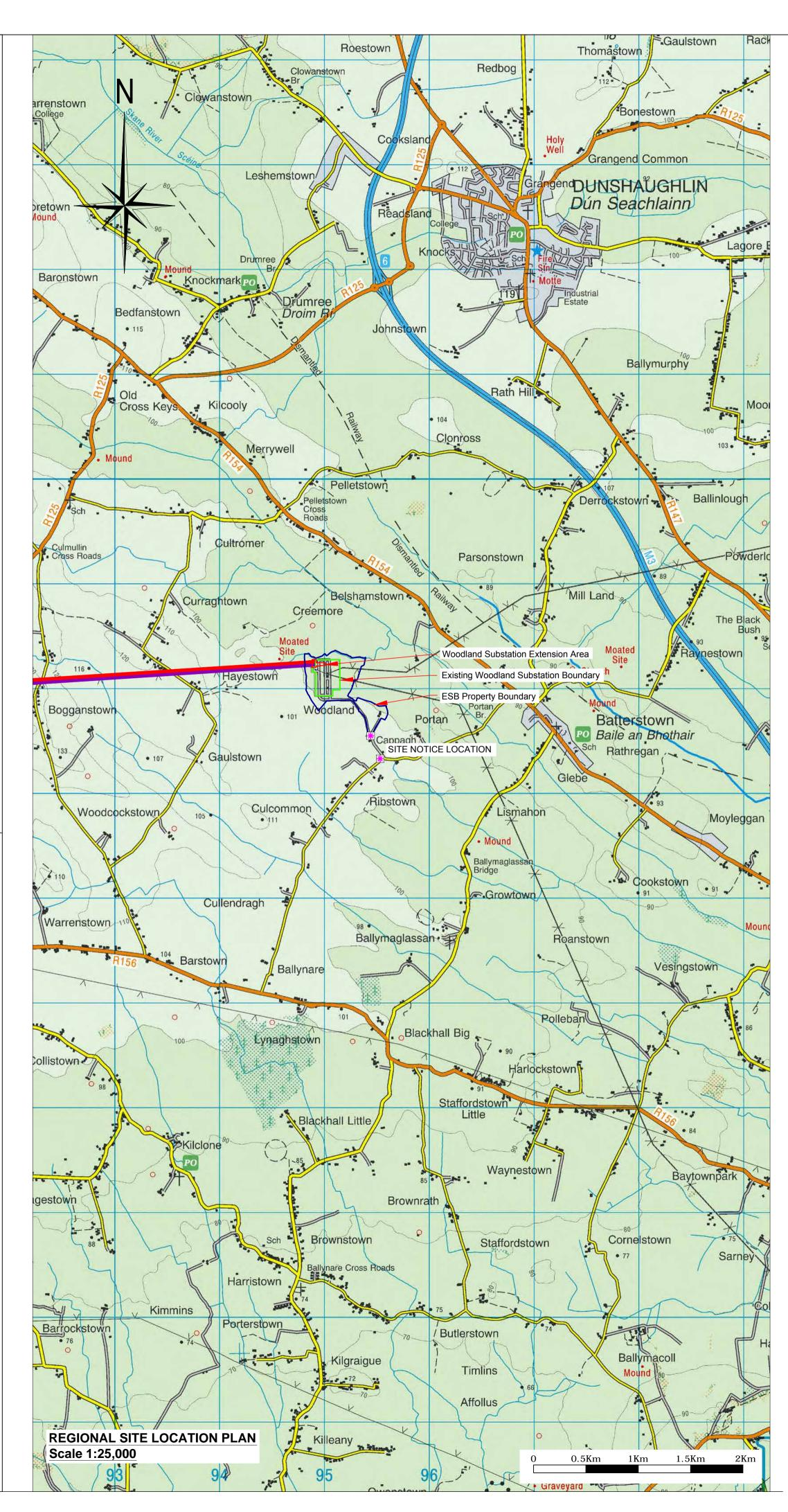


OVERALL SITE PLAN Scale 1:1,000





LEGEND:	
	Woodland Substation Planning Area Existing Woodland Substation Boundary ESB Property Boundary
	Existing 400 kV Double Circuit Line
	Existing Equipment
	Proposed Equipment
*	Site Notice Location



<u>NOTES:</u>

- 1. FIGURED DIMENSIONS ONLY TO BE TAKEN FROM
- THIS DRAWING.
- 2. ALL LEVELS SHOWN RELATE TO ORDNANCE SURVEY DATUM AT MALIN HEAD
- 3. OS DISCOVERY SHEET NO: 2824

Ordnance Survey Ireland Licence number EN 0061514. © Ordnance Survey Ireland/Government of Ireland

A	Jan. '14	PLANNING ISSUE	MN	DG
Rev	Date	Description	Ву	Chkd.




Project:

Client:

NORTH - SOUTH 400 kV INTERCONNECTION DEVELOPMENT

Title: MEATH STUDY AREA (MSA) WOODLAND 400 kV SUBSTATION OVERALL SITE LAYOUT PLAN



6244-2053 Drawing No.: